## Appendix 6 - Proposed LEZ

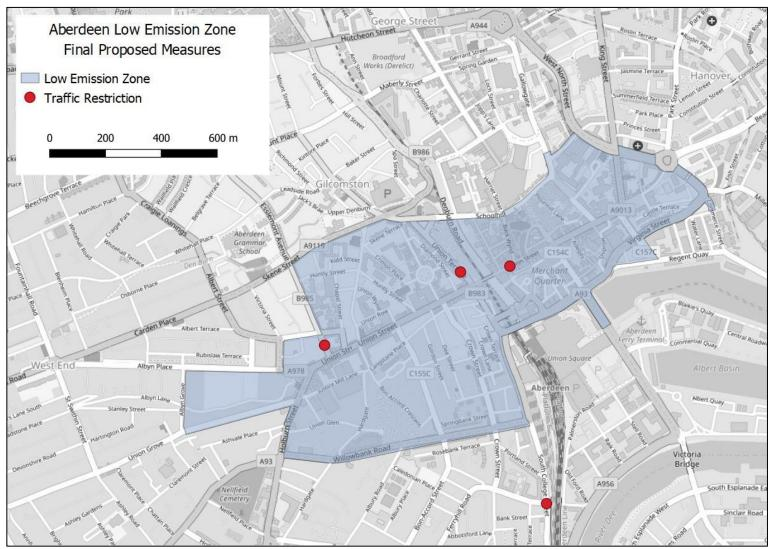


Figure 1: Proposed LEZ Package

Table 1 : Schedule of Streets within Proposed LEZ

Roads within LEZ	Detail
Boundary	
Academy Street	Full length
Adelphi	Full length
Affleck Place	Full length
Affleck Street	Full length
Albany Court	Full length
Albyn Lane	From Albyn Grove Junction to end of lane by Holburn Street
Albyn Place	From Albyn Place Junction to Albyn Place Junction (semi crescent by Harlaw Academy)
Alford Place	Full length
Back Wynd	Full length
Bath Street	Full length
Belmont Street	Full length
Board Street	Full length
Bom-Accord Crescent	Full length
Bom-Accord Crescent Lane	Full length
Bon-Accord Lane	Full length
Bon-Accord Square	Full length
Bon-Accord Street	Full length
Bon-Accord Terrace	Full length
Bridge Place	Full length
Bridge Street	Full length
Carmelite Lane	Full length
Carmelite St	Full length
Castle Street	Full length
Castle Terrace	Full length
Castlehill	Full length
Chapel Street	Full length
College Street	From Windmill Brae Junction to Wapping Street
Commerce Street	From Beach Boulevard Roundabout to Mearns Street Junction
Concert Court	Full length
Correction Wynd	Full length
Craibstone Lane	Full length
Crimon Place	Full length
Crown Lane	Full length
Crown Street	Full length
Crown Terrace	Full length
Dee Place	Full length
Dee Street	Full length
Denburn Road	Full length

Diamond Lane	Full length
Diamond Place	Full length
Diamond Street	Full length
East Craibstone Street	Full length
East Green	Full length
East North Street	Full length
Exchange Lane	Full length
Exchange Street	Full length
Flourmill Lane	Full length
Gaelic Lane	Full length
Gallowgate	From Upperkirkgate Junction to Littlejohn Street Junction
Gilcomstoun Court	Full length
Golden Square	Full length
Gordon Street	Full length
Guild Street	Full length
Hadden Street	Full length
Hardgate	Full length
Holburn Street	From Union Street Junction to Ashvale Place Junction
Huntly Street	Full length
Imperial Place	Full length
Justice Mill Brae	Full length
Justice Mill Lane	Full length
Justice Street	Full length
Kidd Street	Full length
King Street	From Marischal Street Junction to West North Street Junction
Langstane Place	Full length
Lindsay Street	Full length
Little Belmont Street	Full length
Little Chapel Street	Full length
Littlejohn Street	Full length
Marischal Street	Full length
Market Street	From Union Street Junction to Union Square bus station
Market Stance	Full length
Marywell Street	Full length
Minister Lane	Full length
North Silver Street	Full length
Netherkirkgate	Full length
Oldmill Road	Full length
Peacock's Close	Full length
Poultry Market Lane	Full length
Queen Street	Full length

Rennie's Court	Full length
Rennie's Wynd	Full length
Rose Place	Full length
Rose Street	From Thistle Street Junction to Union Street Junction
Ruby Lane	Full length
Ruby Place	Full length
South Silver Street	Full length
Schoolhill	From Upperkirkgate to Back Wynd Junction
Shiprow	Full length
Shoe Lane	Full length
Shore Brae	Full length
Shore Lane	Full length
Skene Terrace	Full length
Springbank Street	Full length
Springbank Terrace	Full length
St John's Place	Full length
St Mary's Place	Full length
St Nicholas Lane	Full length
St Nicholas Street	Full length
Stirling Street	Full length
Strawberry Bank Parade	Full length
Summer Street	Full length
The Green	Full length
Theatre Lane	Full length
Thistle Place	Full length
Thistle Street	From Rose Street Junction to Chapel Street Junction
Trinity Lane	Full length
Trinity Quay	Full length
Trinity Street	Full length
Union Bridge	Full length
Union Glen	From Holburn Street Junction to Bon Accord Gardens
Union Glen Court	Full length
Union Grove	From Albyn Grove Junction to Holburn Street Junction
Union Row	Full length
Union Street	Full length
Union Terrace	Full length
Union Wynd	Full length
Upprtkirkgate	Full length
Virginia Court	Full length
Virginia Street	Full length
W Craibstone Street	Full length
Wapping Street	Full length

Weigh-House Square	Full length
Whitehouse Street	Full length
Willowbank Road	Full length
Willowgate Close	Full length
Windmill Brae	Full length
Windmill Lane	Full length

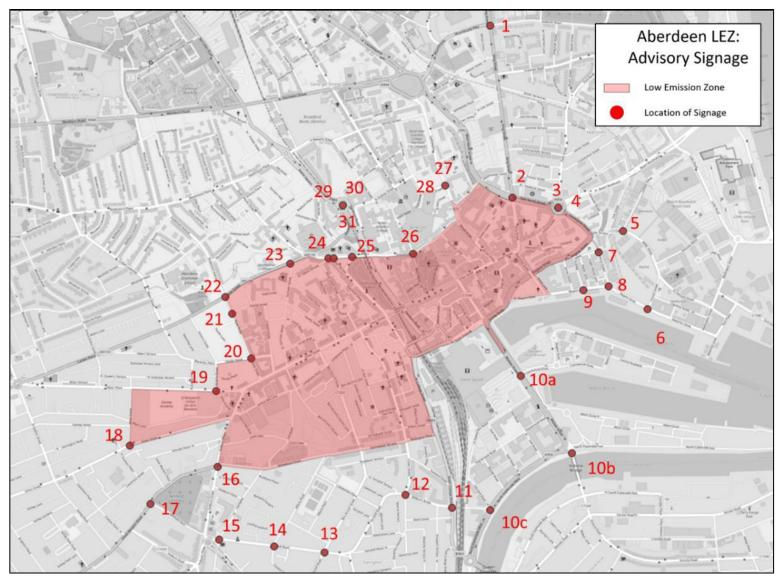


Figure 3: Indicative City Centre LEZ Signage Locations

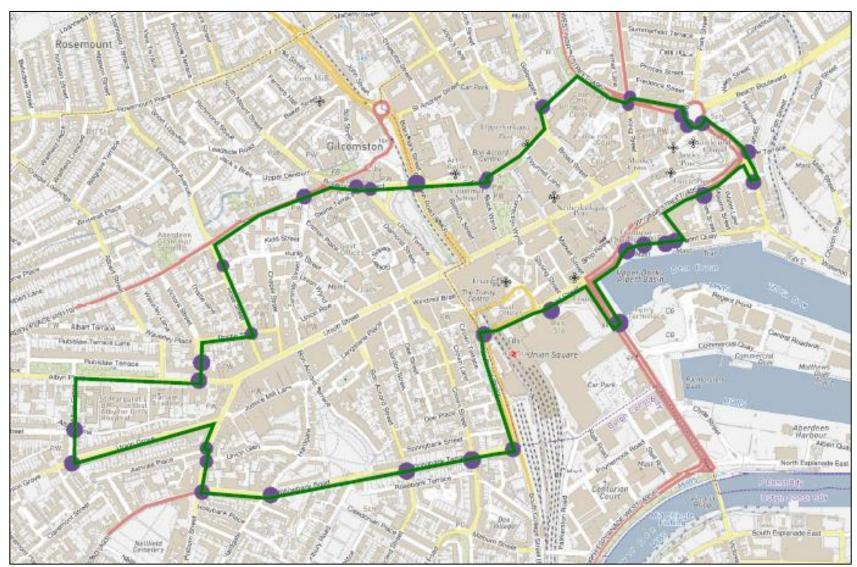


Figure 4: Indicative Enforcement Camera Locations (purple)